THE FUTURE OF SLIGO STREETS

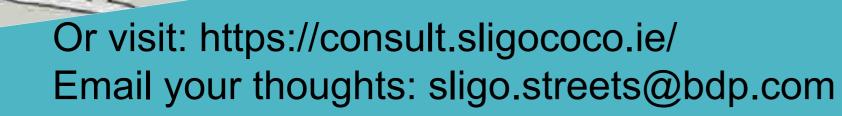
Sligo County Council intend to enhance Stephen Street, Holborn Street, Rockwood Parade, Tobergal Lane and Water Lane as part of the Sligo Public Realm Enhancement Project.

The 2018 Sligo Public Realm Plan set out to enhance the image and setting of this historic city through improvements to its streets and spaces, conserving its built heritage, encouraging people to explore, enabling businesses to flourish and creating a vibrant street scene.

We are working on a design for these streets in line with the Public Realm Plan and we want your help.

HAVE YOUR SAY ON THE EMERGING DESIGNS!





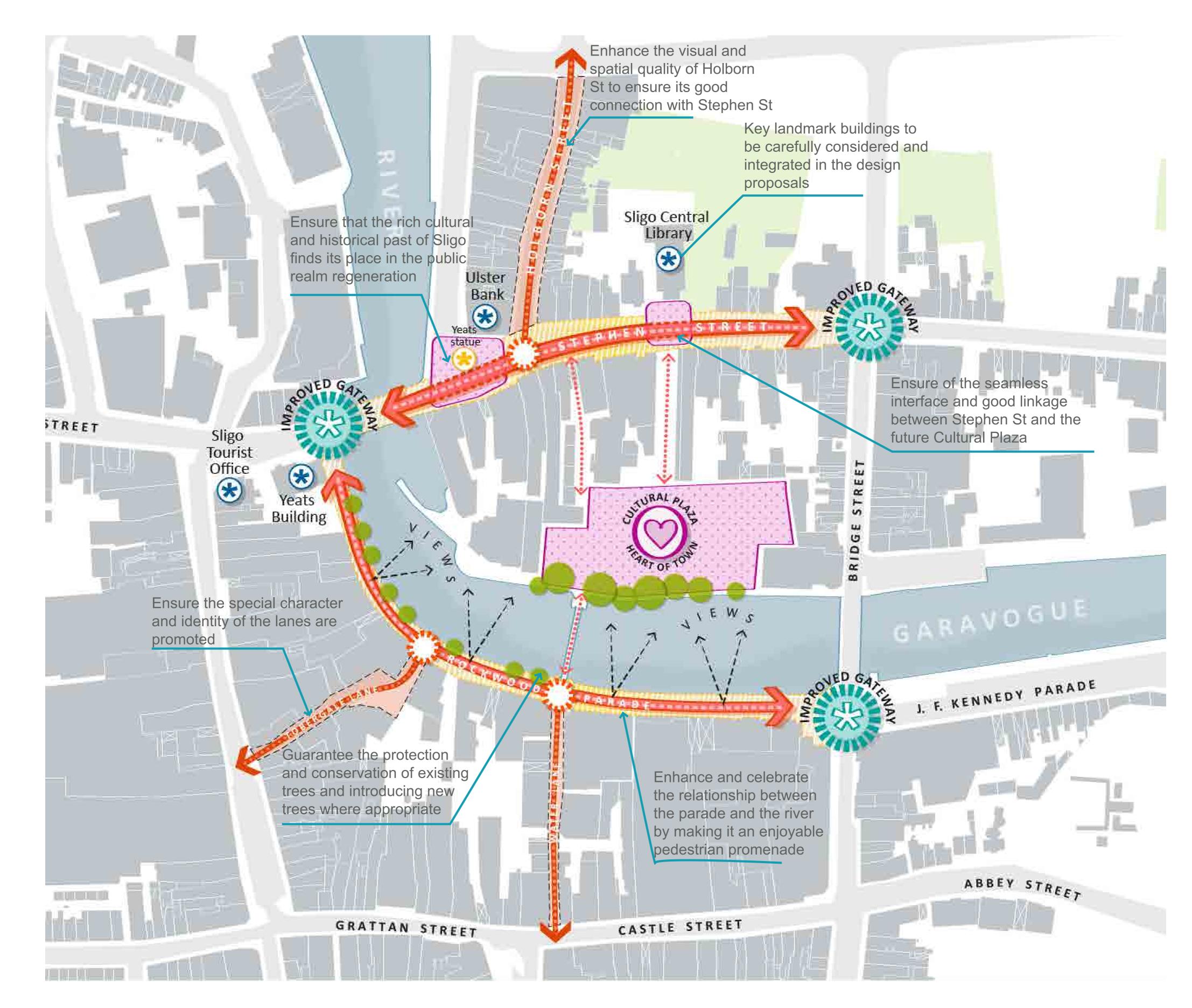
SCAN ME







THE FUTURE OF SLIGO STREETS



In line with the 2018 Public Realm Plan, Sligo County Council intend to enhance Stephen Street, Holborn Street, Rockwood Parade, Tobergal Lane and Water Lane (see red arrows on the map above).

The Public Realm Plan set out to create a vibrant city centre, while celebrating the unique heritage and culture of Sligo. Our design for these streets builds on this vision and aims to inspire residents, visitors and local businesses by providing attractive, healthy and safe spaces to enjoy.

Scan the QR code and help shape our City.

HAVE YOUR SAY ON THE EMERGING DESIGNS.

Visit https://consult.sligococo.ie/ and leave your comments. You can also email any thoughts to: sligo.streets@bdp.com

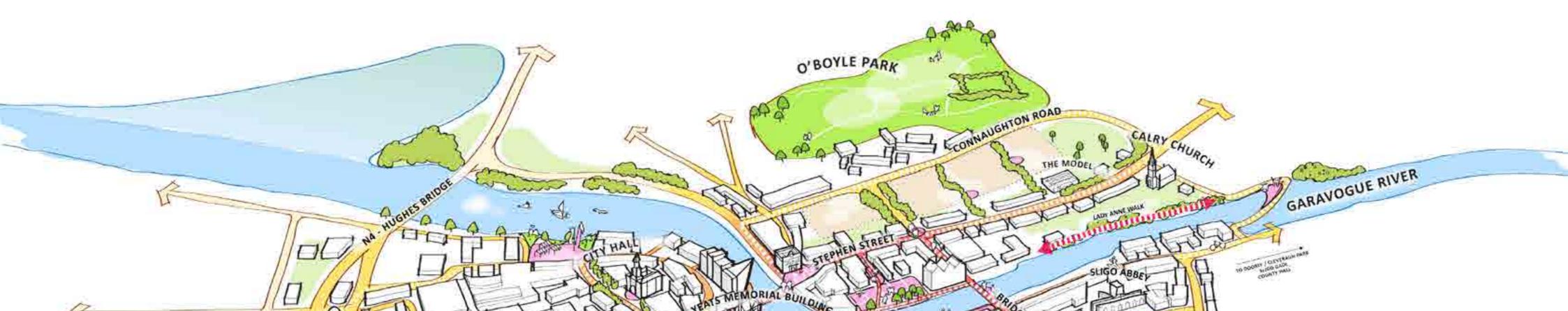






PUBLIC REALM DESIGN OBJECTIVES

This diagram shows the overall vision for Sligo, positioning Stephen Street, Holborn Street, Rockwood Parade, Tobergal Lane and Water lane at the core of the proposed enhancements. See below for the guiding principles on which our design is based:



"To enhance the image and setting of this historic city through the enhancement of its streets and spaces, conservation of its built heritage, encouraging people to explore, businesses to flourish and creating a vibrant street scene"

Sligo City Centre Public Realm Action Plan 2018



DIARMADA



STERN WHOLE







OF MATERIALS.

S. WHOL Y

GO CATHEDRAL

HERITAGE.



CREATE MEMORABLE AND IDENTIFIABLE SPACES WHERE PEOPLE WANT TO BE.

DESIGN SPACES TO BE FLEXIBLE AND SUITABLE FOR MULTIPLE USES.















- EXISTING VIEW OF STEPHEN STREET
- Stephen Street Enhancements:
- Provide wider footpaths for a better pedestrian experience.
- Remove bollards and street clutter to provide showcase seating and stepped plaza.
- Celebrate heritage, architecture and the Yeats Statue with seating and planting.

S T E P H P H P H P H P H

Ζ

ARTISTIC IMPRESSION OF STEPHEN STREET

- Introduce trees and planting for local wellbeing.
- Introduce high quality paving and street furniture.





EXISTING VIEW OF HOLBORN STREET

Holborn Street Enhancements:

HOLBOR STREET

ARTISTIC IMPRESSION OF HOLBORN STREET

- Provide wider footpaths where possible.
- Remove overhead wires
- Introduce new paving surface to footpaths and loading bay.
- Create the opportunity for spill-out spaces for local businesses.











EXISTING VIEW OF ROCKWOOD PARADE

Rockwood Parade Enhancements:

- Create riverside pedestrian promenade with high quality paving.
- Focus on riverside activation with feature seating, lighting and highlighting cultural interpretation.

X C

0

ARTISTIC IMPRESSION OF ROCKWOOD PARADE

- Protect and conserve (where possible) existing trees whilst enhancing their setting.
- Define activity space for local businesses, e.g tables and chairs.



EXISTING VIEW OF TOBERGAL LANE

Tobergal and Water Lane Enhancements:

- Introduce planting and feature tree to Tobergal Lane.





ERGA A N E

- Remove bollards and street clutter to improve pedestrian experience.
- Introduce high quality paving to footpaths with opportunities for cultural interpretation.
- Enhance local dining experience with over-head lighting and by defining activity space.

ARTISTIC IMPRESSION OF TOBERGAL LANE





