


S:\archs\Projects\1.18.18 Group Housing at Glenview Ash lane\2.0 Drawings\2.2 Statutory Approvals\1.0 Part VIII\Part 8\1.18.18-SCC-Site-M3-A-3000.rvt



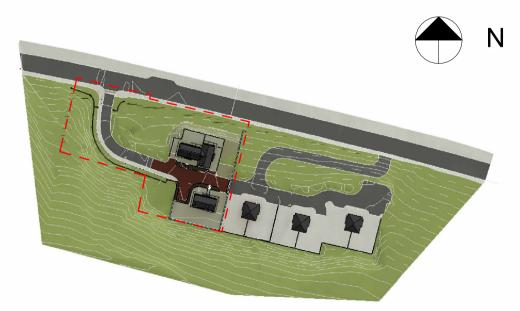
SLIGO COUNTY COUNCIL HOUSING CAPITAL TEAM



DO NOT SCALE FROM THIS DRAWING.

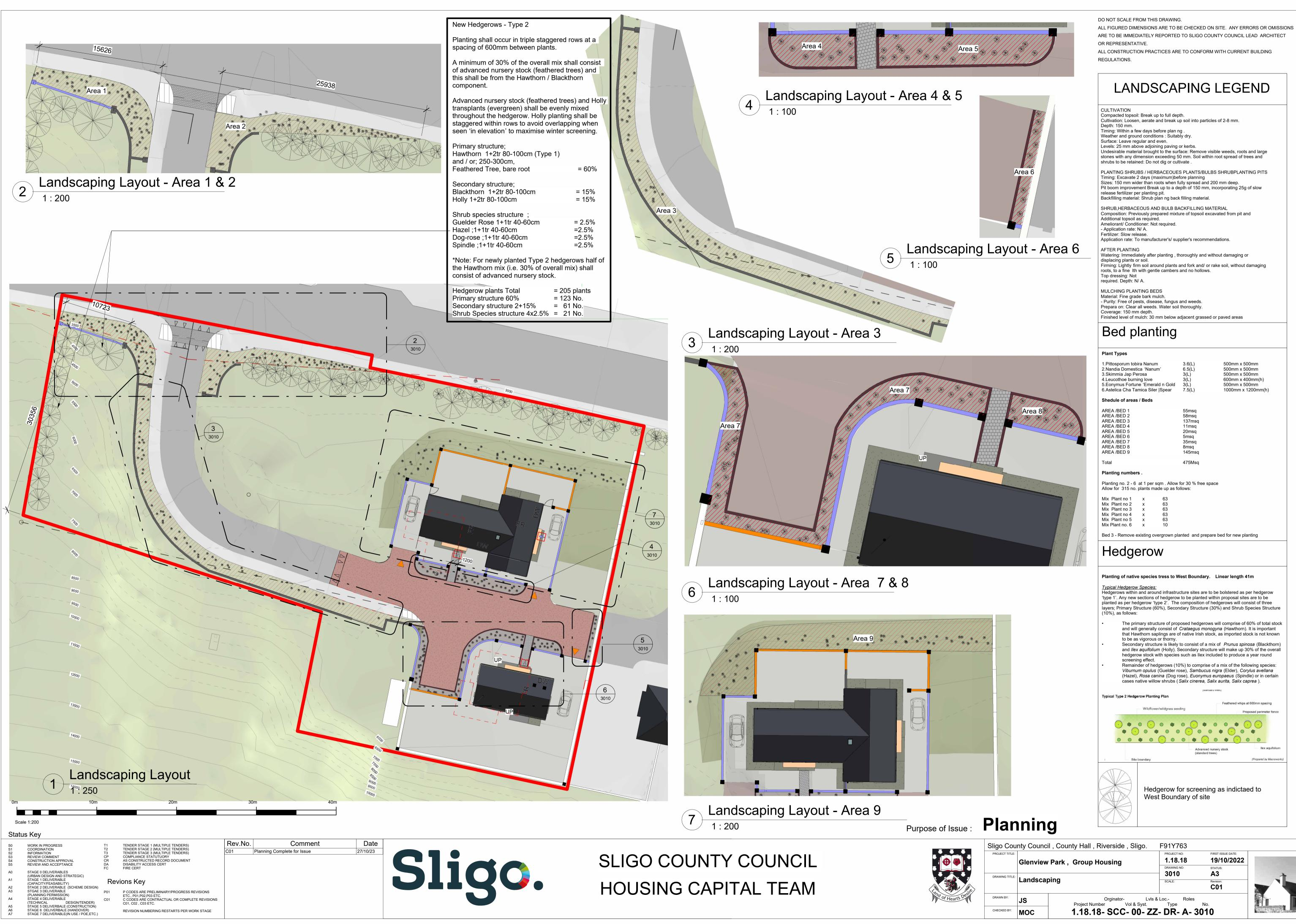
ALL FIGURED DIMENSIONS ARE TO BE CHECKED ON SITE. ANY ERRORS OR OMISSIONS ARE TO BE IMMEDIATELY REPORTED TO SLIGO COUNTY COUNCIL LEAD ARCHITECT

OR REPRESENTATIVE. ALL CONSTRUCTION PRACTICES ARE TO CONFORM WITH CURRENT BUILDING REGULATIONS.



Purpose of Issue : Planning

ligo Cou	nty Counc	il , County Hall , Riverside , Sligo.	F91Y763		
PROJECT TITLE: DRAWING TITLE:		v Park,Group Housing ions / 3D Views	PROJECT NO: 1.18.18 DRAWING NO: 3003 SCALE:	FIRST ISSUE DATE: 19/10/2022 STATUS: A3 Revision: C01	1
DRAWN BY: CHECKED BY:	JS MOC	Orginator- Lvls Project Number Vol & Syst. 1.18.18- SCC- 00- ZZ			



S:\archs\Projects\1.18.18 Group Housing at Glenview Ash lane\2.0 Drawings\2.2 Statutory Approvals\1.0 Part VIII\Part 8\1.18.18-SCC-Site-M3-A-3000.rvt

LANDSCAPING LEGEND

Cultivation: Loosen, aerate and break up soil into particles of 2-8 mm.

Undesirable material brought to the surface: Remove visible weeds, roots and large stones with any dimension exceeding 50 mm. Soil within root spread of trees and

PLANTING SHRUBS / HERBACEOUES PLANTS/BULBS SHRUBPLANTING PITS Sizes: 150 mm wider than roots when fully spread and 200 mm deep. Pit boom improvement Break up to a depth of 150 mm, incorporating 25g of slow

SHRUB, HERBACEOUS AND BULB BACKFILLING MATERIAL Composition: Previously prepared mixture of topsoil excavated from pit and

Vatering: Immediately after planting , thoroughly and without damaging or Firming: Lightly firm soil around plants and fork and/ or rake soil, without damaging roots, to a fine lth with gentle cambers and no hollows.

Finished level of mulch: 30 mm below adjacent grassed or paved areas

500mm x 500mm 500mm x 500mm 500mm x 500mm 600mm x 400mm(h) 500mm x 500mm 1000mm x 1200mm(h) Planting no. 2 - 6 at 1 per sqm . Allow for 30 % free space

Planting of native species tress to West Boundary. Linear length 41m

Hedgerows within and around infrastructure sites are to be bolstered as per hedgerow 'type 1'. Any new sections of hedgerow to be planted within proposal sites are to be planted as per hedgerow 'type 2'. The composition of hedgerows will consist of three layers; Primary Structure (60%), Secondary Structure (30%) and Shrub Species Structure

- The primary structure of proposed hedgerows will comprise of 60% of total stock and will generally consist of Crataegus monogyna (Hawthorn). It is important that Hawthorn saplings are of native Irish stock, as imported stock is not known Secondary structure is likely to consist of a mix of Prunus spinosa (Blackthorn)
- and Ilex aquifolium (Holly). Secondary structure will make up 30% of the overall hedgerow stock with species such as llex included to produce a year round Remainder of hedgerows (10%) to comprise of a mix of the following species:
- Viburnum opulus (Guelder rose), Sambucus nigra (Elder), Corylus avellana (Hazel), Rosa canina (Dog rose), Euonymus europaeus (Spindle) or in certain cases native willow shrubs (Salix cinerea, Salix aurita, Salix caprea).

Feathered whips at 600mm spacing

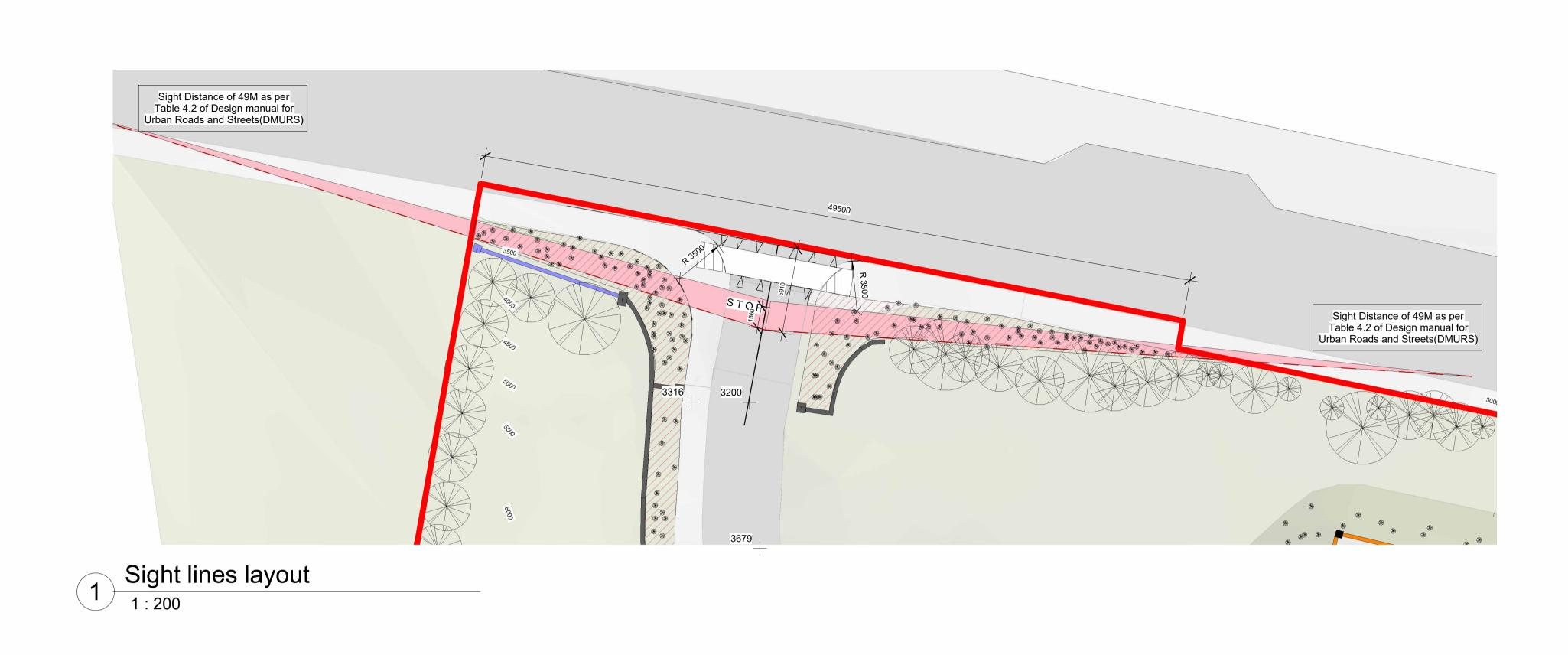
llex aquifolium

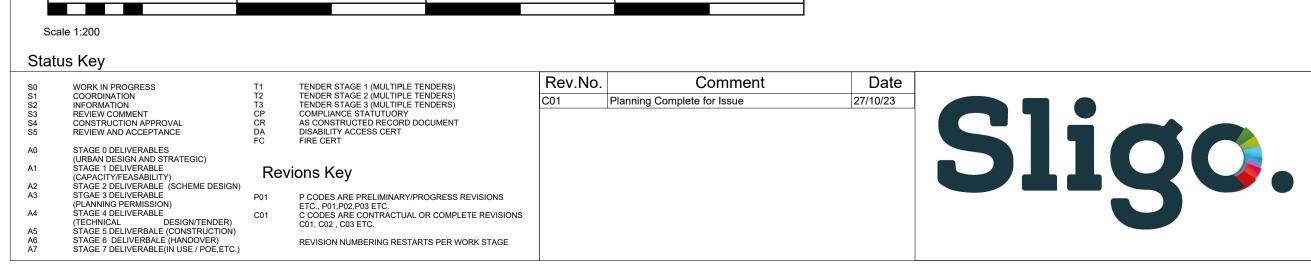
(Prepared by Macroworks)

Proposed perimeter fence Ĭ\$ (+) 0 \$ 0 0 (+) 0 0 \$ (+) 0 \$ 0 0 \$ 0 🕣 0 0 \$ 🕣 0 \$ 🕣 0 0

Advanced nursery stock

ligo Cou	Inty Council	, County Hall , Riverside , Sligo.	F91Y763			
PROJECT TITLE:	Glenview Park,Group Housing		PROJECT NO:	FIRST ISSUE DATE:		
			1.18.18	19/10/2022		
			DRAWING NO:	STATUS:		
DRAWING TITLE:	Landscaping		3010	A3		
			SCALE:	Revision:	-	
DRAWN BY:	JS	Orginator- Lvls & Loc Roles Project Number Vol & Syst. Type No.				
CHECKED BY:	мос	1.18.18- SCC- 00- ZZ- DR- A- 3010				





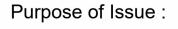
30m

40m

S:\archs\Projects\1.18.18 Group Housing at Glenview Ash lane\2.0 Drawings\2.2 Statutory Approvals\1.0 Part VIII\Part 8\1.18.18-SCC-Site-M3-A-3000.rvt

20m

0m







SLIGO COUNTY COUNCIL HOUSING CAPITAL TEAM ALL FIGURED DIMENSIONS ARE TO BE CHECKED ON SITE. ANY ERRORS OR OMISSIONS ARE TO BE IMMEDIATELY REPORTED TO SLIGO COUNTY COUNCIL LEAD ARCHITECT

OR REPRESENTATIVE. ALL CONSTRUCTION PRACTICES ARE TO CONFORM WITH CURRENT BUILDING REGULATIONS.

Purpose of Issue : Planning

PROJECT TITLE:		, County Hall , Riverside , Sligo.	PROJECT NO: 1.18.18	FIRST ISSUE DATE: 19/10/2022		
	Glenview Park,Group Housing		DRAWING NO:	STATUS:		
DRAWING TITLE:	Sight Lines Layout		SCALE:	A3 Revision: C01	1	
DRAWN BY:	JS	Orginator- Lvls & Loc Roles Project Number Vol & Syst. Type No. 1.18.18- SCC- 00- ZZ- DR- A- 3011				
CHECKED BY:	мос					

DO NOT SCALE FROM THIS DRAWING.