AT-ATP-002 Carrignagat to Collooney

DRAWING TITLE

Location Map Site Layout Plan Proposed Kerb & Footway Plan Sheet 1 of 8 Proposed Kerb & Footway Plan Sheet 2 of 8 Proposed Kerb & Footway Plan Sheet 3 of 8 Proposed Kerb & Footway Plan Sheet 4 of 8 Proposed Kerb & Footway Plan Sheet 5 of 8 Proposed Kerb & Footway Details Sheet 6 of 8 Proposed Bus Shelter Superstructure Sheet 7 of 8

O.S. 1192, 1193 LICENCE NUMBER 2020 / 30 CCMA / SLIGO COUNTY COUNCII Ordnance Survey Ireland. All rights reserved.



Sligo.



Drawing Contents: Site Carrignagat to Collooney.

DRAWING NO.

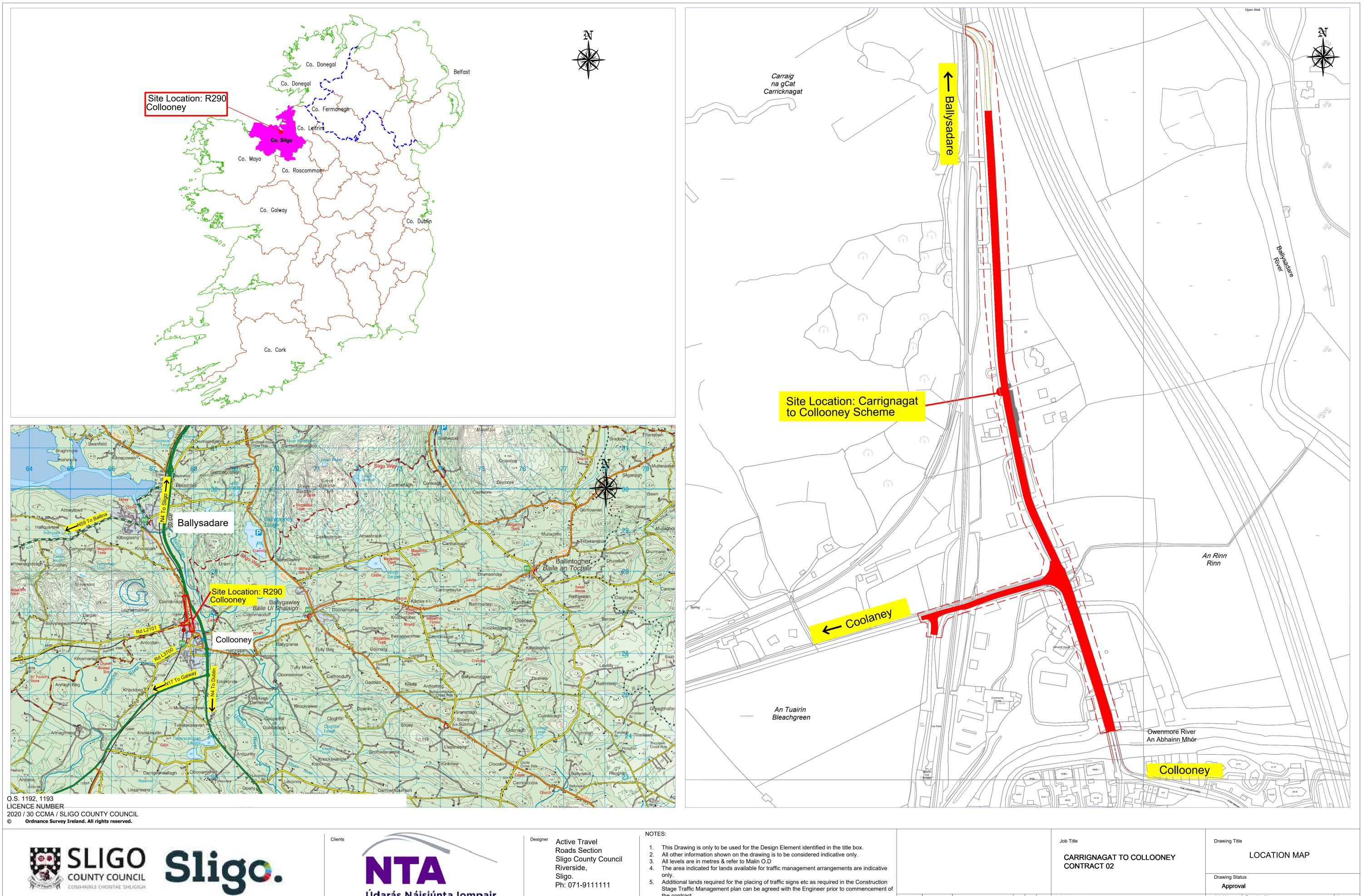
SCC-AT-ATP- 02-000-00 SCC- AT-ATP-02-000-01 SCC- AT-ATP-02-1100-0 SCC- AT-ATP-02-1100-0 SCC- AT-ATP-02-1100-0 SCC- AT-ATP-02-1100-0 SCC- AT-ATP-02-1100-0 SCC- AT-ATP-02-1100-0 SCC- AT-ATP-02-1100-0

| | NOTES: | | | | | |
|---|---|--------------|--------------------|--------------------------------|----------|----------|
| Active Travel Roads Section Sligo County Council Riverside, Sligo. Ph: 071-9111111 | This Drawing is only to be used for the Design Element identified in the title box. All other information shown on the drawing is to be considered indicative only. All levels are in metres & refer to Malin O.D The area indicated for lands available for traffic management arrangements are indicative only. Additional lands required for the placing of traffic signs etc as required in the Construction Stage Traffic Management plan can be agreed with the Engineer prior to commencement of | | | | | |
| | the contract6. Available lands for accommodation works to be agreed between between the contractor and the landowner. | A01 Issue | 06.03.2023 Date | Issue for Approval Description | AC By | Pł Ch |



|) |
|----|
| 1 |
| 01 |
| 02 |
| 03 |
| 04 |
| 05 |
|)6 |
|)7 |

| | Job Title CARRIGNAGAT TO COLLOONEY CONTRACT 02 | | | Drawing Title TITLE SHEET | | | | |
|------|--|-------------|------------|------------------------------|---------------|-----|--|--|
| | | | | Drawing Sta Approv | | | | |
| РΚ | POR | Scale at A1 | NTS | Job No | Drawing No | | | |
| Chkd | Appd | Date: | March 2023 | AT-ATP-02 | SCC-AT-ATP-02 | A01 | | |
| | | | | | | | | |

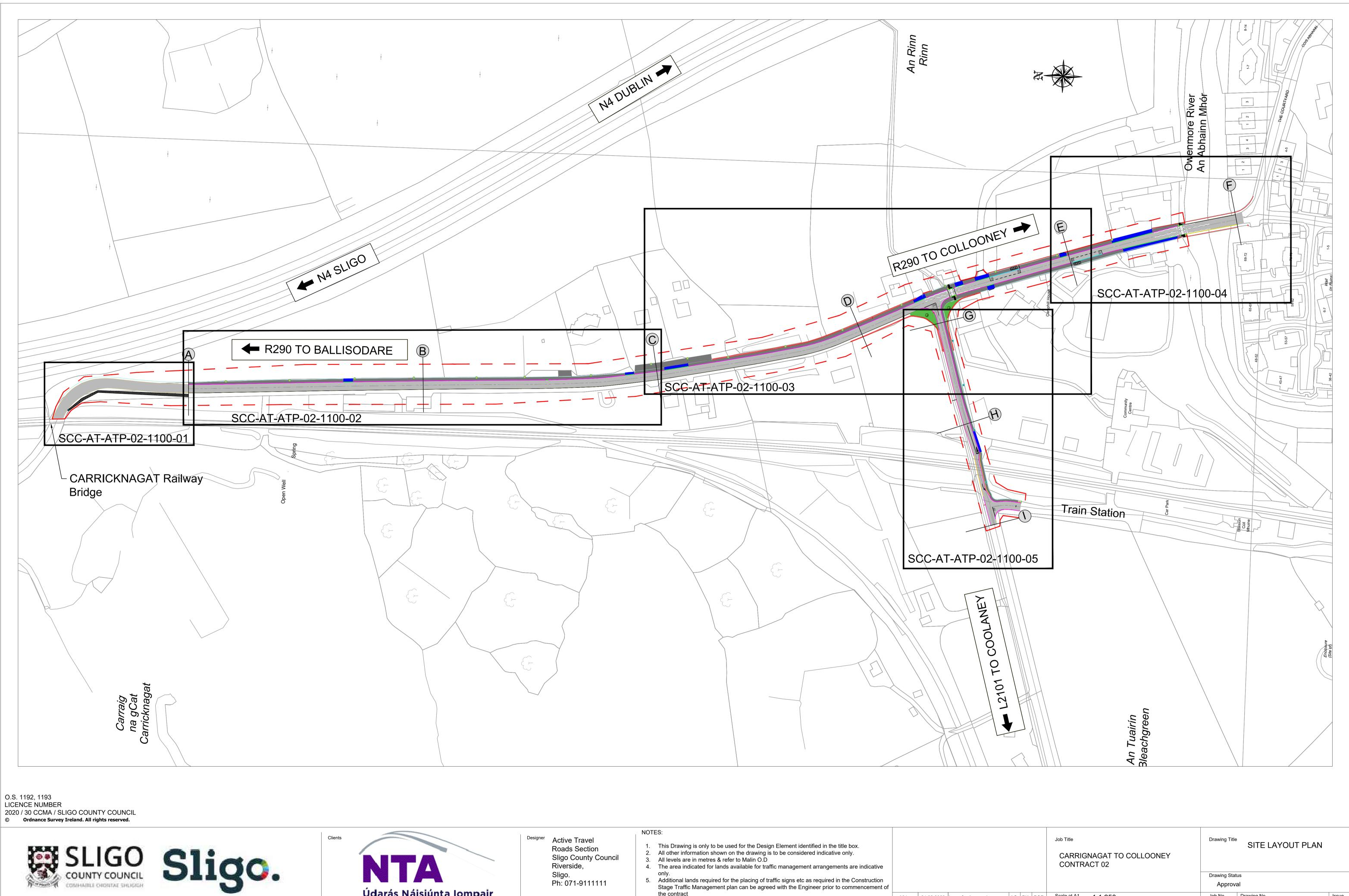




NTA **Údarás Náisiúnta Iompair** National Transport Authority

| Designer Roads Section Sligo County Council Riverside, Sligo. Ph: 071-9111111 | NOTES: This Drawing is only to be used for the Design Element identified in the title box. All other information shown on the drawing is to be considered indicative only. All levels are in metres & refer to Malin O.D The area indicated for lands available for traffic management arrangements are indicative only. Additional lands required for the placing of traffic signs etc as required in the Construction Stage Traffic Management plan can be agreed with the Engineer prior to commencement of | | | | | | |
|--|---|-------|------------|--------------------|----|------|------|
| | the contract6. Available lands for accommodation works to be agreed between between the contractor and | A01 | 06.03.2023 | Issue for Approval | AC | PK | POR |
| | the landowner. | Issue | Date | Description | Ву | Chkd | Appd |
| | | | | | | | |

| | CONTRACT 02 | | | | | |
|---|------------------|----------------|----------------------|-------|--|--|
| | | Drawing Status | | | | |
| | | Approval | | | | |
| R | Scale at A1 NTS | Job No | Drawing No | Issue | | |
| d | Date: March 2023 | AT-ATP-02 | SCC-AT-ATP-02-000-00 | A01 | | |



O.S. 1192, 1193 LICENCE NUMBER 2020 / 30 CCMA / SLIGO COUNTY COUNCIL






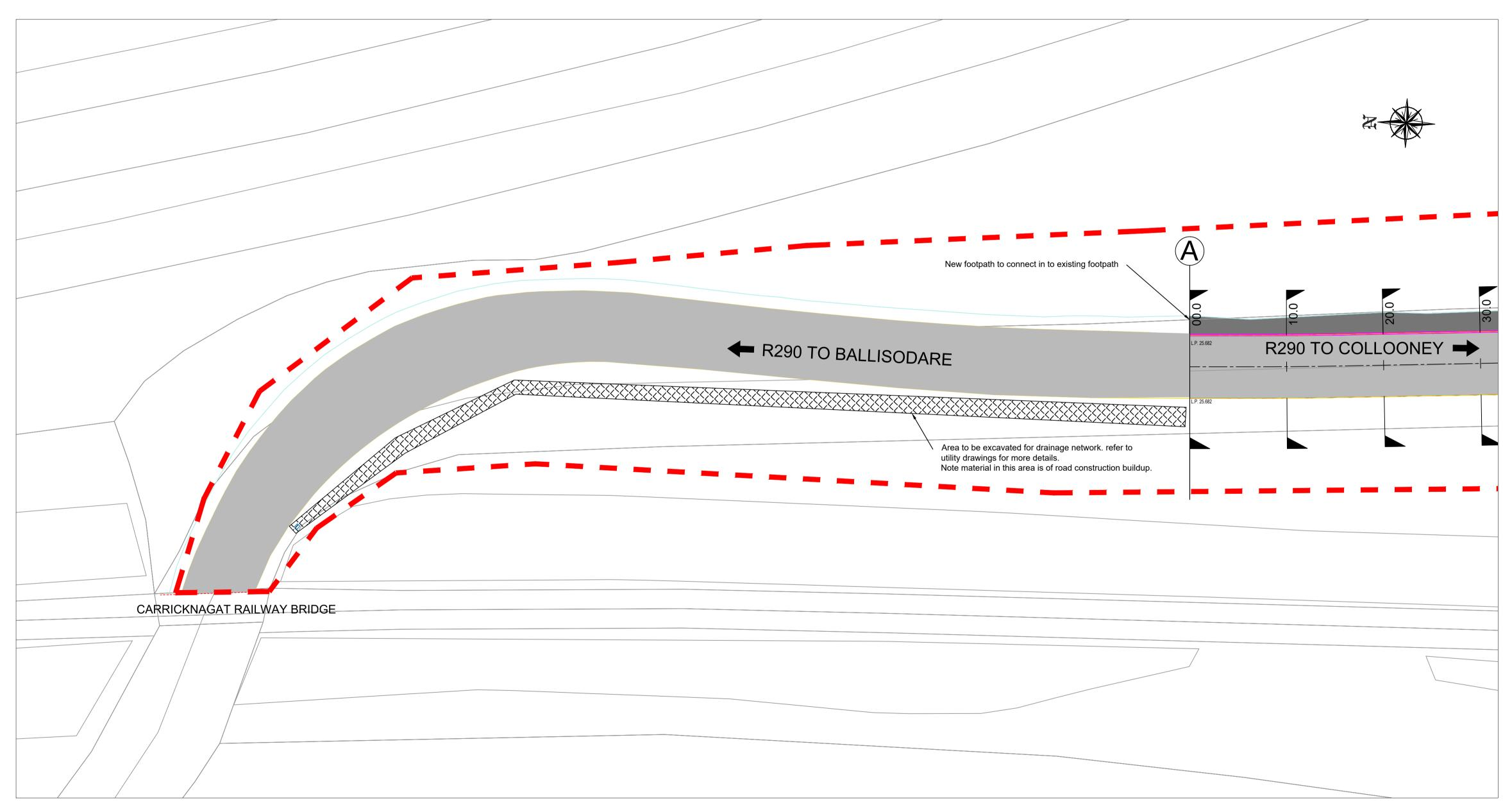
| esigner | Active Travel |
|---------|-------------------|
| | Roads Section |
| | Sligo County Coun |
| | Riverside, |
| | Sligo. |
| | Ph: 071-9111111 |
| | |

- the contract 6. Available lands for accommodation works to be agreed between between the contractor and the landowner.

| A01 | 01.03.2023 | Issue for Approval | AC | ΡK |
|-------|------------|--------------------|----|-----|
| Issue | Date | Description | Ву | Chk |
| | | | | |

 POR
 Scale at A1
 1:1,250
 Job No Drawing No Issue A01 AT-ATP-02 SCC-AT-ATP-02-000-01 Date: March 2023 nkd Appd





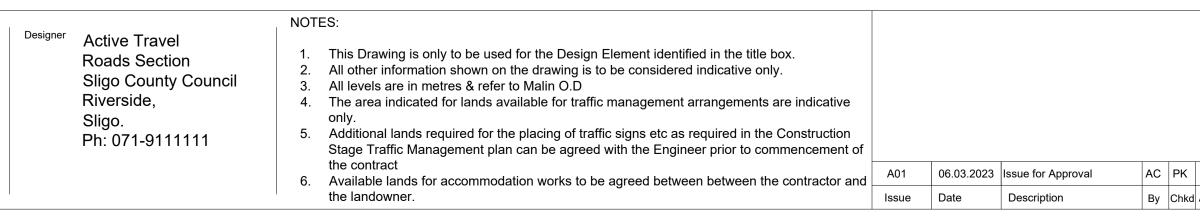
ROAD 1: Railway Bridge - CH0.00

O.S. 1192, 1193 LICENCE NUMBER 2020 / 30 CCMA / SLIGO COUNTY COUNCIL © Ordnance Survey Ireland. All rights reserved.









Notes:

•

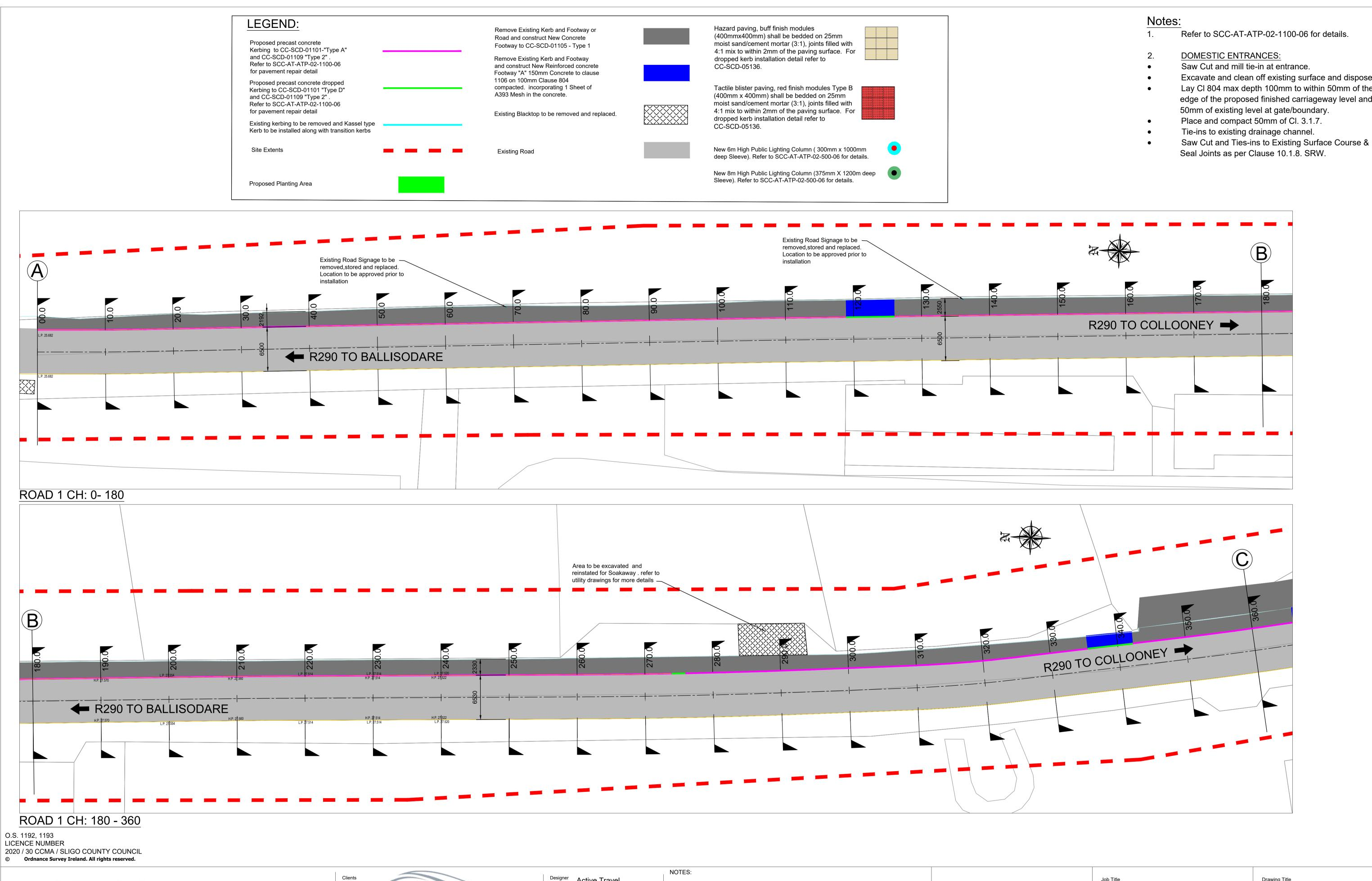
٠

٠

Refer to SCC-AT-ATP-02-1100-06 for details. 1.

- DOMESTIC ENTRANCES: 2.
 - Saw Cut and mill tie-in at entrance.
- Excavate and clean off existing surface and dispose of same. Lay CI 804 max depth 100mm to within 50mm of the
- edge of the proposed finished carriageway level and to within 50mm of existing level at gate/boundary.
- Place and compact 50mm of Cl. 3.1.7. ۲ Tie-ins to existing drainage channel. •
- Saw Cut and Ties-ins to Existing Surface Course & ٠
 - Seal Joints as per Clause 10.1.8. SRW.

| | Job Title CARRIGNAGAT TO COLLOONEY CONTRACT 02 | | | Drawing Title | Drawing Title PROPOSED KERB & FOOTWAY PLAN SHEET 1 OF 8 | | | | | |
|----|--|-------------|------------|------------------------|--|-------|--|--|--|--|
| | | | | Drawing Stat Approv | | | | | | |
| (| POR | Scale at A1 | 1:200 | Job No | Drawing No | Issue | | | | |
| kd | Appd | Date: | March 2023 | AT-ATP-02 | SCC-AT-ATP-02-1100-01 | A01 | | | | |







Designer Active Travel Roads Section Sligo County Council Riverside, Sligo. Ph: 071-9111111

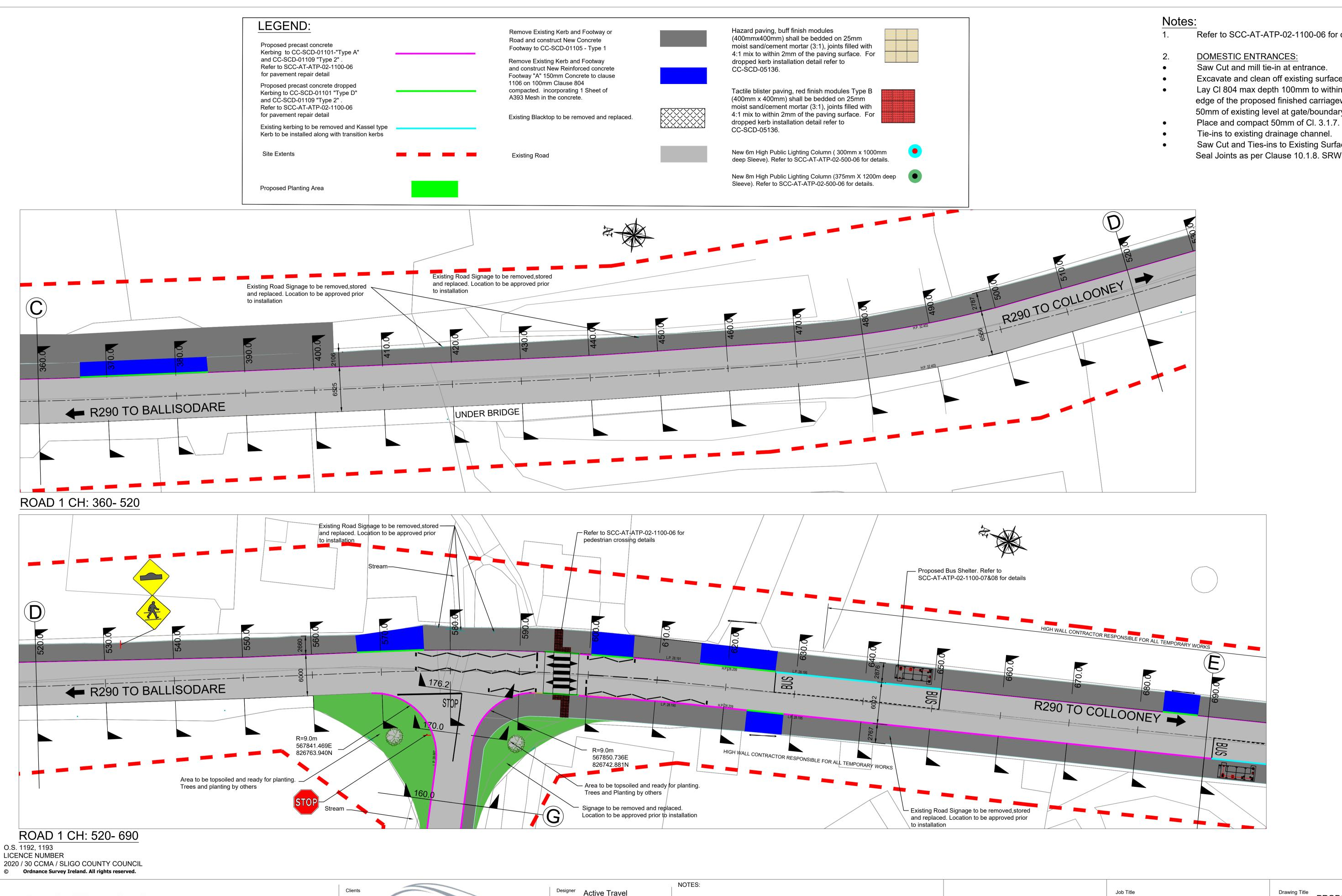
- This Drawing is only to be used for the Design Element identified in the title box.
 All other information shown on the drawing is to be considered indicative only.
- All levels are in metres & refer to Malin O.D 3.
- 4. The area indicated for lands available for traffic management arrangements are indicative only.
- 5. Additional lands required for the placing of traffic signs etc as required in the Construction Stage Traffic Management plan can be agreed with the Engineer prior to commencement of
- the contract 6. Available lands for accommodation works to be agreed between between the contractor and the landowner.

A01 06.03.2023 Issue for Approval AC PK By Chkd Issue Date Description

Refer to SCC-AT-ATP-02-1100-06 for details.

- - Excavate and clean off existing surface and dispose of same. Lay CI 804 max depth 100mm to within 50mm of the
 - edge of the proposed finished carriageway level and to within 50mm of existing level at gate/boundary.

| Job Title CARRIGNAGAT TO COLLOONEY CONTRACT 02 | | Drawing Title | Drawing Title PROPOSED KERB & FOOTWAY PLAN SHEET 2 OF 8 | | | | | | |
|--|------|---------------|--|--------------|-----------------------|-------|--|--|--|
| | | | | Drawing Stat | Drawing Status | | | | |
| | | | | Approv | al | | | | |
| K | POR | Scale at A1 | 1:250 | Job No | Drawing No | Issue | | | |
| nkd | Appd | Date: | March 2023 | AT-ATP-002 | SCC-AT-ATP-02-1100-02 | A01 | | | |







Active Travel **Roads Section** Sligo County Council Riverside, Sligo. Ph: 071-9111111

the landowner.

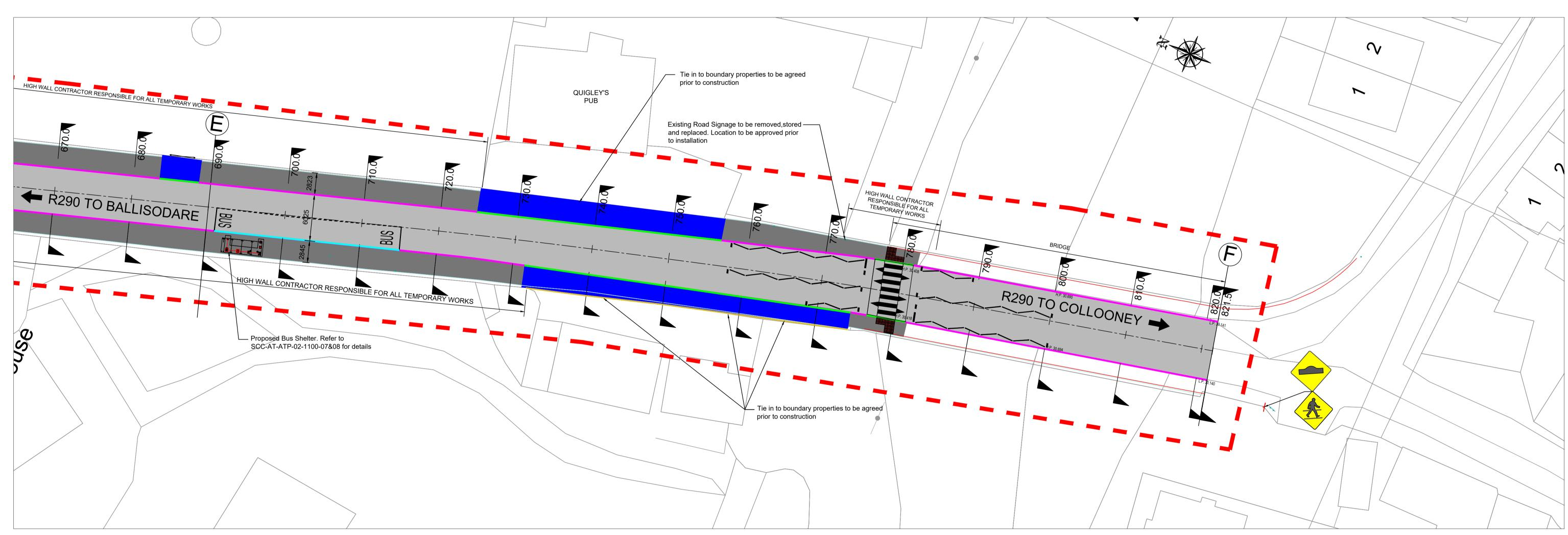
- 1. This Drawing is only 2. All other information
- All levels are in metre 3
- 4. The area indicated fo only.
- Additional lands requ 5. Stage Traffic Manage the contract 6. Available lands for ac

| nly to be used for the Design Element identified in the title box. on shown on the drawing is to be considered indicative only. etres & refer to Malin O.D d for lands available for traffic management arrangements are indicative | | | | | | | NAGAT TO COLLOONEY ACT 02 | Drawing Titl | Drawing Title PROPOSED KERB & FOOTWAY PLAN SHEET 3 OF 8 | | | |
|--|-------|------------|--------------------|----------|-----------|-------------|------------------------------|--------------|--|-------|--|--|
| equired for the placing of traffic signs etc as required in the Construction | | | | Approval | | | | | | | | |
| agement plan can be agreed with the Engineer prior to commencement of | A02 | 08.03.2023 | Kerb Line Amended | AC | POR POR | | | Арріо | a | | | |
| r accommodation works to be agreed between between the contractor and | A01 | 01.03.2023 | Issue for Approval | AC | PK POR | Scale at A1 | 1:250 | Job No | Drawing No | Issue | | |
| | Issue | Date | Description | Ву | Chkd Appd | Date: | March 2023 | AT-ATP-02 | SCC-AT-ATP-02-1100-03 | A02 | | |
| · · · · · · · · · · · · · · · · · · · | | | 1 | | | | | | | | | |

Refer to SCC-AT-ATP-02-1100-06 for details.

- DOMESTIC ENTRANCES:
 - Saw Cut and mill tie-in at entrance.
- Excavate and clean off existing surface and dispose of same. Lay CI 804 max depth 100mm to within 50mm of the
- edge of the proposed finished carriageway level and to within 50mm of existing level at gate/boundary.
- Saw Cut and Ties-ins to Existing Surface Course &
 - Seal Joints as per Clause 10.1.8. SRW.

| LEGEND: Proposed precast concrete Kerbing to CC-SCD-01101-"Type A" and CC-SCD-01109 "Type 2" . Refer to SCC-AT-ATP-02-1100-06 for pavement repair detail Proposed precast concrete dropped Kerbing to CC-SCD-01101 "Type D" and CC-SCD-01109 "Type 2" . Refer to SCC-AT-ATP-02-1100-06 for pavement repair detail Existing kerbing to be removed and Kassel type Kerbing to be removed and Kassel type | Remove Existing Kerb an Road and construct New Footway to CC-SCD-011 Remove Existing Kerb an and construct New Reinf Footway "A" 150mm Con 1106 on 100mm Clause a compacted. incorporatin A393 Mesh in the concre |
|--|---|
| Kerb to be installed along with transition kerbs Site Extents | Existing Road |
| Proposed Planting Area | |



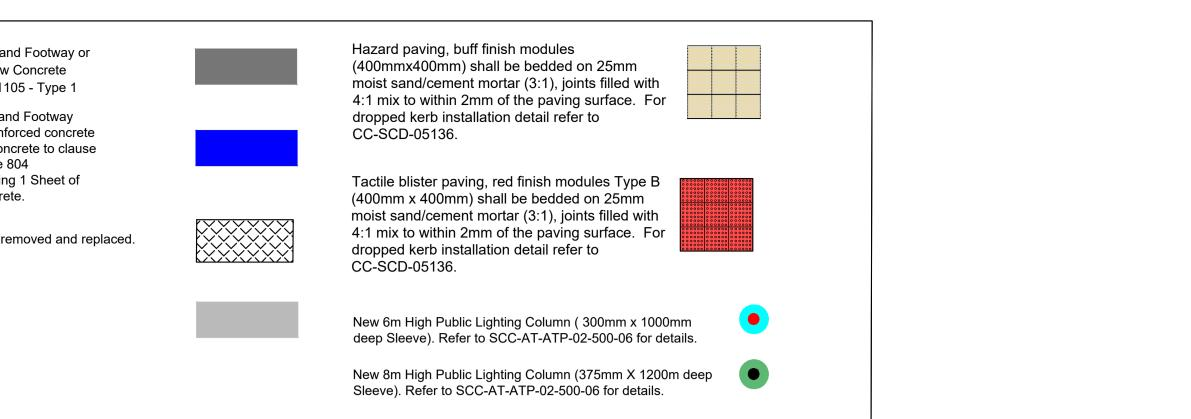
ROAD 1 CH: 690 - 821.5

O.S. 1192, 1193 LICENCE NUMBER 2020 / 30 CCMA / SLIGO COUNTY COUNCIL © Ordnance Survey Ireland. All rights reserved.





Designer



| | | NOTES: | | | |
|-------------|---|--|-------|------------|--------------------|
| F S F | Active Travel Roads Section Sligo County Council Riverside, Sligo. Ph: 071-9111111 | This Drawing is only to be used for the Design Element identified in the title box. All other information shown on the drawing is to be considered indicative only. All levels are in metres & refer to Malin O.D The area indicated for lands available for traffic management arrangements are indicative only. Additional lands required for the placing of traffic signs etc as required in the Construction Stage Traffic Management plan can be agreed with the Engineer prior to commencement of | | | |
| | | the contract6. Available lands for accommodation works to be agreed between between the contractor and the con | A01 | 06.03.2023 | Issue for Approval |
| | | the landowner. | Issue | Date | Description |

Issue Date

Description

Notes:

•

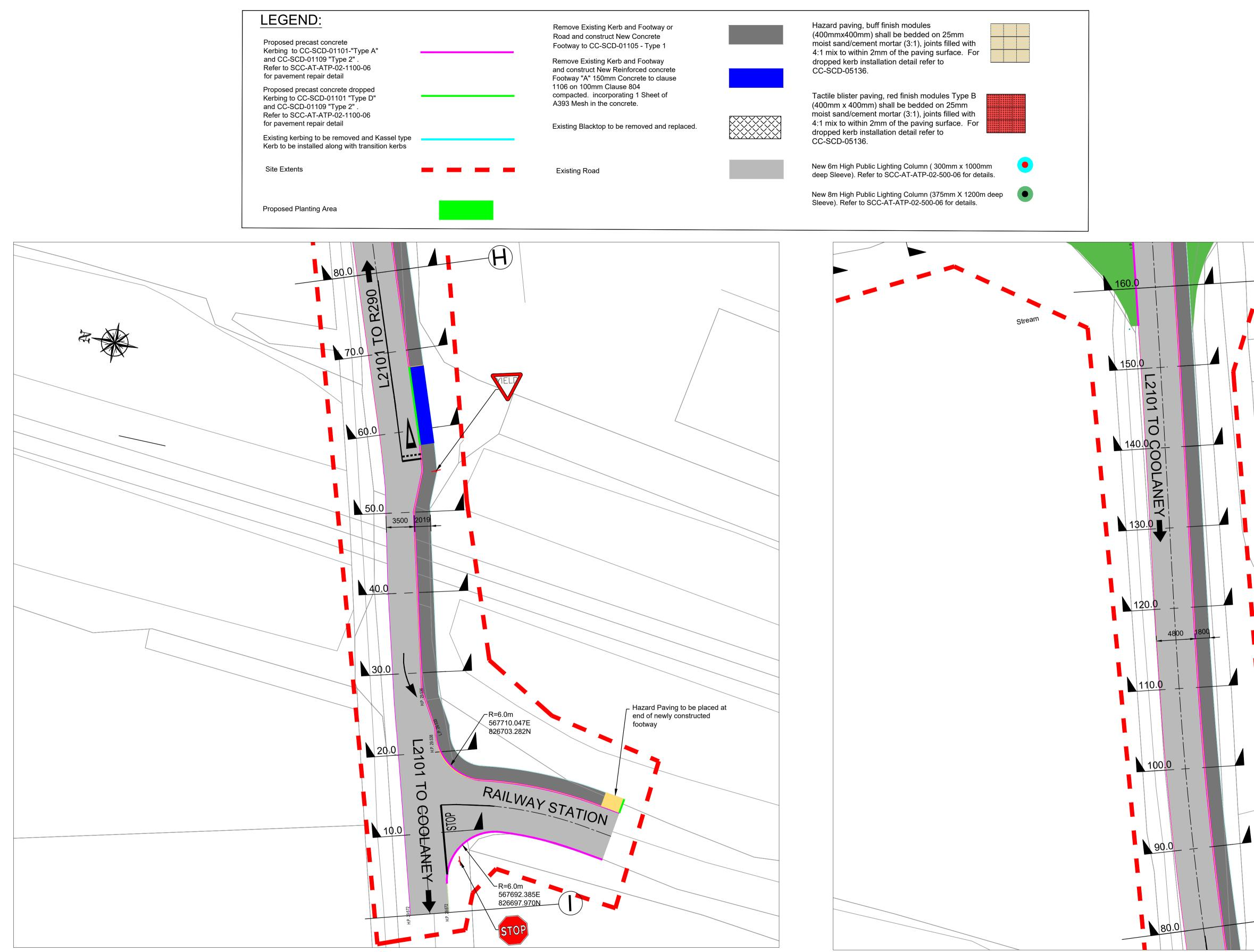
۲

•

Refer to SCC-AT-ATP-02-1100-06 for details. 1.

- DOMESTIC ENTRANCES: 2.
 - Saw Cut and mill tie-in at entrance.
 - Excavate and clean off existing surface and dispose of same. Lay CI 804 max depth 100mm to within 50mm of the
 - edge of the proposed finished carriageway level and to within 50mm of existing level at gate/boundary.
- Place and compact 50mm of Cl. 3.1.7. • •
- Tie-ins to existing drainage channel. •
 - Saw Cut and Ties-ins to Existing Surface Course & Seal Joints as per Clause 10.1.8. SRW.

| | | | | Job Title CARRIGN CONTRAC | AGAT TO COLLOONEY CT 02 | Drawing Title | PROPOSED KERB & FOOTWAY PLAN SHEET 4 OF 8 | |
|--|----|------|------|---------------------------------|----------------------------|---------------|---|-------|
| | | | | | | Approv | al | |
| | AC | РК | POR | Scale at A1 | 1:250 | Job No | Drawing No | Issue |
| | Ву | Chkd | Appd | Date: | March 2023 | AT-ATP-02 | SCC-AT-ATP-02-1100-04 | A01 |



ROAD 2 CH: 0 - 100







Clients

ROAD 2 CH: 100 - 176.2

Designer Active Travel Roads Section Sligo County Council Riverside, Sligo. Ph: 071-9111111

NOTES:

the landowner.

5.

- This Drawing is only to be used for the Design Element identified in the title box.
 All other information shown on the drawing is to be considered indicative only.
- All other information shown on the drawing is to be considered indicative only.
 All levels are in metres & refer to Malin O.D
- 4. The area indicated for lands available for traffic management arrangements are indicative only.
- Additional lands required for the placing of traffic signs etc as required in the Construction Stage Traffic Management plan can be agreed with the Engineer prior to commencement of
- the contract6. Available lands for accommodation works to be agreed between between the contractor and

| CARRIGNAGAT TO COLLOONEY FOOTWAY | Drawing Title PROPOSED KERB & FOOTWAY PLAN SHEET 5 OF 8 | | |
|---|--|--|--|
| Drawing Status Approval | | | |
| A01 06.03.2023 Issue for Approval AC PK POR Scale at A1 1:250 Job No Drawing No | Issue | | |
| Issue Date Description By Chkd Appd Date: March 2023 AT-ATP-02 SCC-AT-ATP-02- | 100-05 A01 | | |

Notes:

•

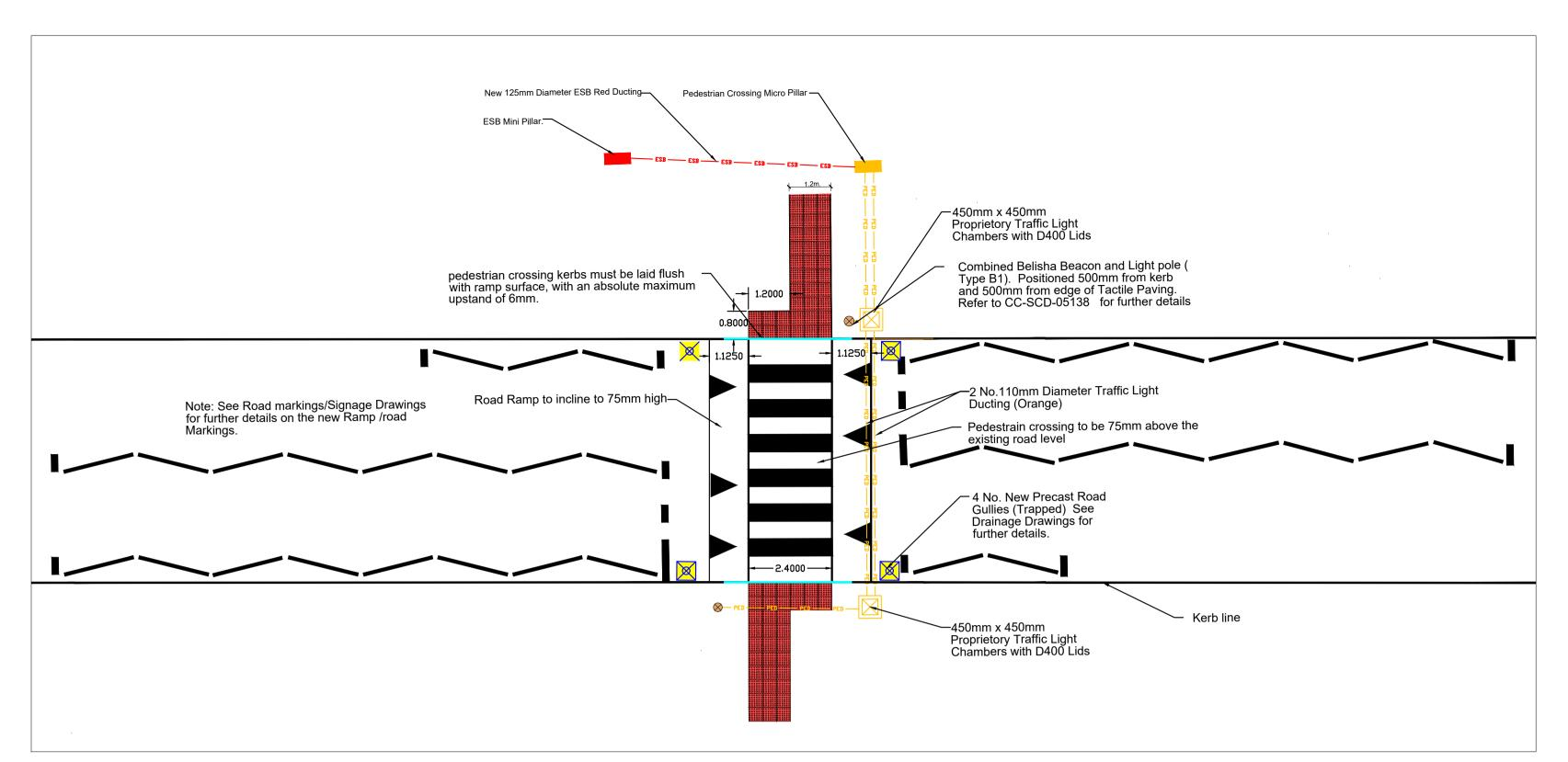
۲

•

٠

1. Refer to SCC-AT-ATP-02-1100-06 for details.


- 2. <u>DOMESTIC ENTRANCES:</u>
 - Saw Cut and mill tie-in at entrance.
 - Excavate and clean off existing surface and dispose of same. Lay CI 804 max depth 100mm to within 50mm of the
 - edge of the proposed finished carriageway level and to within 50mm of existing level at gate/boundary.
- Place and compact 50mm of Cl. 3.1.7.
- Tie-ins to existing drainage channel.
- Saw Cut and Ties-ins to Existing Surface Course & Seal Joints as per Clause 10.1.8. SRW.
- G, $-(\mathbf{H})$





Notes;-

- 1. Thermoplastic Road Markings:-The new "STOP" (M114) and "SLOW" (M106) Markings
- as shown on this drawing is to comprise of 1600mm lettering. 2. This drawing must be read in conjunction with Chapter 7 the Traffic signs Manual. (Dept of
- Transport publication) for pricing / clarification and installation purposes.
- 3. All longitudinal line markings to be .150m wide unless stated otherwise on this drawing 4. The Stop Line at junctions (RRM 017) shall be .2m wide N.B. This drawing must be read in conjunction with Chapter 7, Volume 2, Traffic signs Manual. (Dept of Transport publication) for pricing and clarification purposes.



W 130: Road Hump



W 140A: Pedestrians Crossing Newly Installed kerbs -

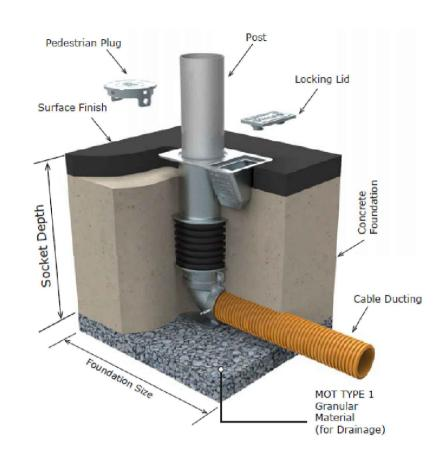


O.S. 1192, 1193 LICENCE NUMBER 2020 / 30 CCMA / SLIGO COUNTY COUNCIL © Ordnance Survey Ireland. All rights reserved.







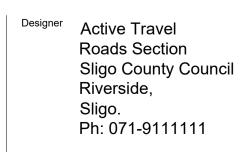


DETAIL OF SOCKET FOR BELISHA BEACON



SOCKET FOR BEL

PAVEMENT REPAIR DETAIL

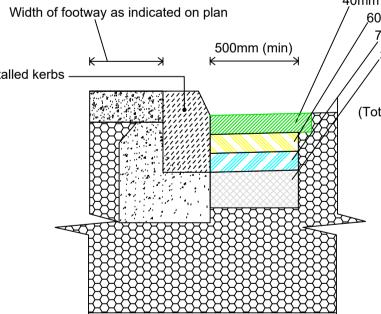


NOTES:

- This Drawing is only to be used for the Design Element identified in the title box.
 All other information shown on the drawing is to be considered indicative only.
- All levels are in metres & refer to Malin O.D 3.
- 4. The area indicated for lands available for traffic management arrangements are indicative only.
- Additional lands required for the placing of traffic signs etc as required in the Construction 5.
- Stage Traffic Management plan can be agreed with the Engineer prior to commencement of the contract
- 6. Available lands for accommodation works to be agreed between between the contractor and the landowner.

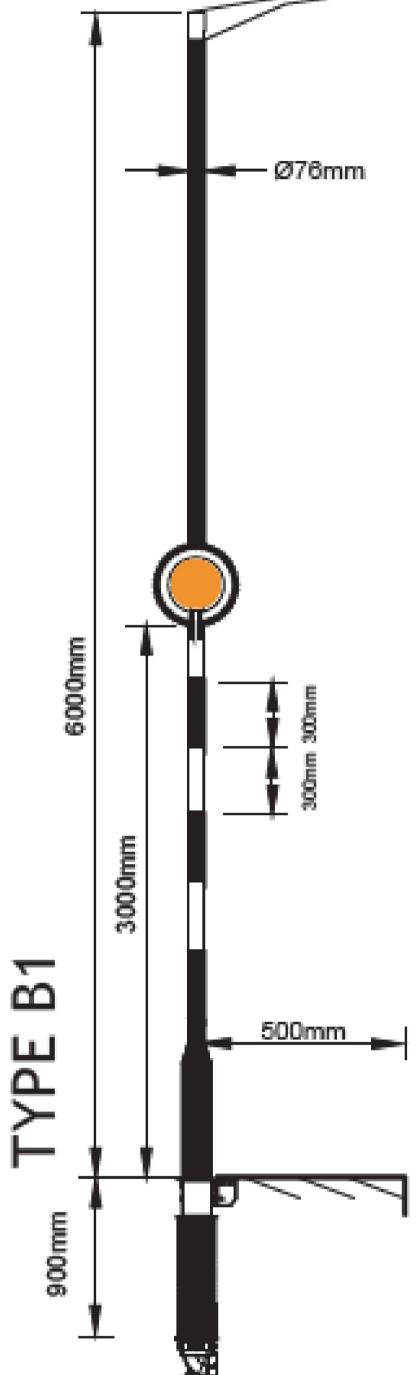
| LISH | HA BE | ACON | | | | | 900mm | | | | | | | |
|------|------------|--------------------|----|----|-----|-------------------------------|--------------------|--------|-----|---------|-----------------|-------------------------------------|--------|--------------|
| | | | | | | | OMBINED GHT TYP | | | | | | | |
| | | | | | | | | | | | | | | |
| | | | | | | Job Title CARRIG CONTRA | GNAGAT TO CA | OLLOON | NEY | Drawing | Title | PROPOSED FOOTWAY D SHEET 6 OF | ETAILS | |
| | | | | | | CARRIG | | OLLOON | NEY | Drawing | | FOOTWAY D SHEET 6 OF | ETAILS | |
| A01 | 06.03.2023 | Issue for Approval | AC | PK | POR | CARRIG | | OLLOON | NEY | Drawing | Status roval | FOOTWAY D SHEET 6 OF | ETAILS | Issue A01 |

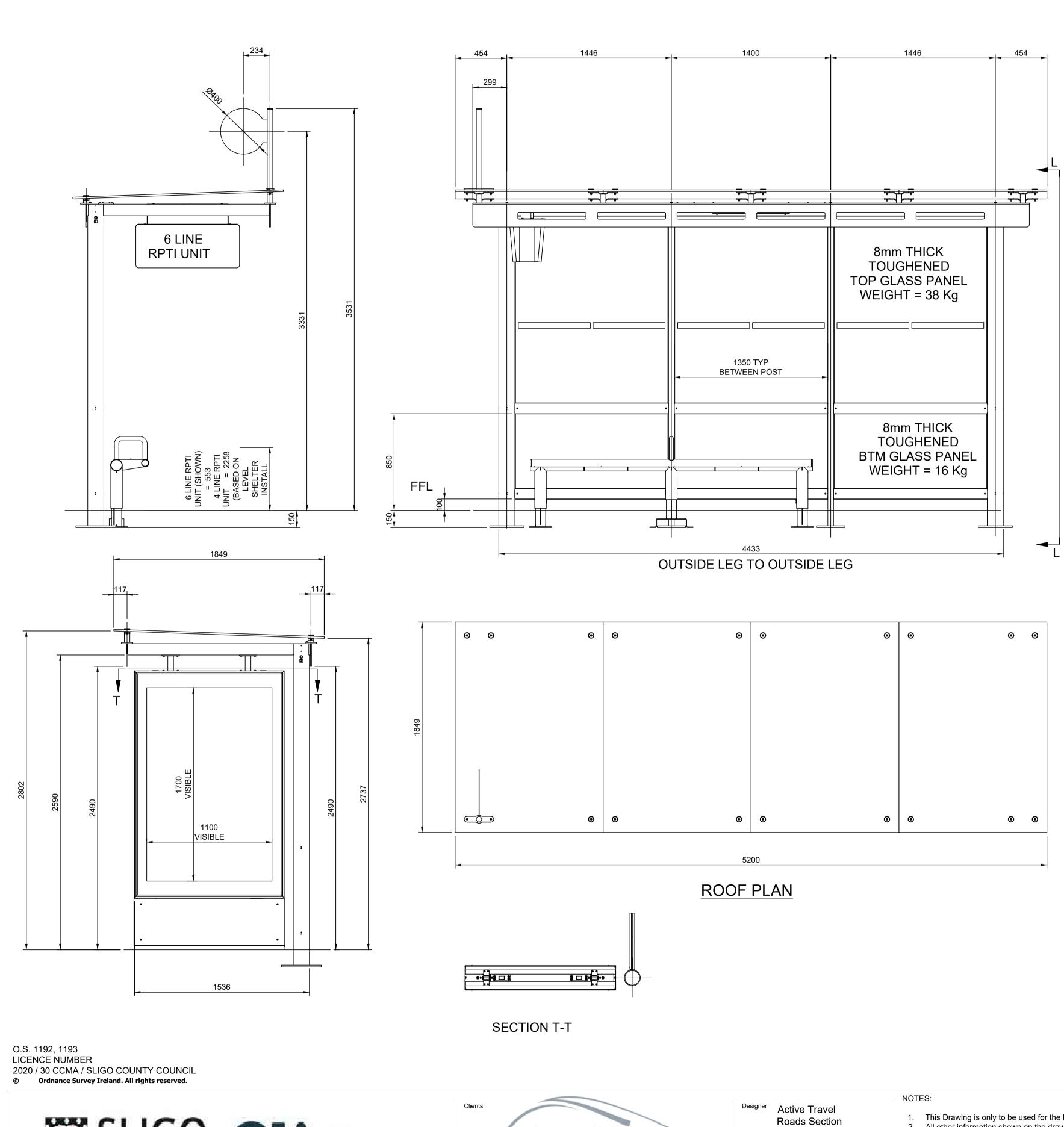




40mm of SMA 14 surf PMB 65/105-60 des to CI942 60mm of AC 20 dense bin 40/60 rec to CL906 75mm of AC 20 dense bin 40/60 rec to CL906 ,300mm of Clause 804

(Total Repair Depth 475mm)











EXAMPLE OF BUS SHELTER

| Active Travel | |
|----------------------|--|
| Roads Section | This Drawing is only to be used for the Design Element identified in the title box. All other information shown on the drawing is to be considered indicative only. |
| Sligo County Council | All levels are in metres & refer to Malin O.D |
| Riverside, | 4. The area indicated for lands available for traffic management arrangements are indicative |
| Sligo. | only. |
| Ph: 071-9111111 | 5. Additional lands required for the placing of traffic signs etc as required in the Construction |
| | Stage Traffic Management plan can be agreed with the Engineer prior to commencement of the contract |
| | 6. Available lands for accommodation works to be agreed between between the contractor and |

the landowner.

A0106.03.2023Issue for ApprovalACPKIIssueDateDescriptionByChkdA

| | | Job Title CARRIGNAGAT TO COLLOONEY CONTRACT 02 | Drawing Title | Drawing Title PROPOSED BUS SHELTER SUPERSTRUCTURE SHEET 7 OF 8 | | | | |
|----|------|--|------------------------|---|-------|--|--|--|
| | | | Drawing Stat Approv | | | | | |
| (| POR | Scale at A1 1:20 | Job No | Drawing No | Issue | | | |
| kd | Appd | Date: March 2023 | AT-ATP-02 | SCC-AT-ATP-02-1100-07 | A01 | | | |